

Accessibility Guide

Museum of the Order of St John

museum@sja.org.uk, 020 7324 4005, http://museumstjohn.org.uk/

Guided Tour

The Lost Priory of the medieval Order of St John

Step back in time through St John's Gate to medieval London and delve into the little-known story of the Priory of the Order of St John. Set just beyond the walls of the City of London, the Priory was a vast and prosperous estate established as the English headquarters of the religious military order. This tour will take you into the church and underground into the remarkable twelfth-century crypt as you hear about the history of the Order of St John from its origins in holy Jerusalem to dissolution at the hands of King Henry VIII.

Tours will last approximately 45 minutes.

A large part of this tour will take place outside so please dress appropriately for the weather.

Disabled visitors may bring a carer or companion with them on the tour for free.

At a Glance

3 Level Access

There are steps along the tour route. Please contact us if steps are not possible for you
and we can discuss alternative options for viewing the spaces to which level access is
possible.

Access with steps

• There are a total of 40 ascending and 40 descending steps along the tour route.

Visual

· Some parts of the venue have low lighting.

Seating

 There are seats available in some of the areas that the guided tour visits. None of the seats have arms, but all have backs.

♀ Toilet for disabled visitors

There is a toilet for disabled visitors which can be used before or after the tour.

Contents

Accessibility Guide	1
Museum of the Order of St John	1
Guided Tour	1
The London Priory of the medieval Order of St John	1
At a Glance	2
Getting here	4
Travel by public transport	4
Parking at St John's Gate	5
Arrival	6
Getting around inside St John's Gate	7
🏂 Reception and shop	7
Museum public toilets	8
The guided tour route	9
Stop 1: The south side of St John's Gate	9
Stop 2: St John's Square	10
Stop 3: The Priory Gallery	11
Stop 4: The Crypt	12
Stop 5: The Priory Church	13
Stop 6: The Cloister Garden	14
Stop 7: St John's Square	

Getting here



St John's Gate where the Museum is housed. The entrance is under the Gate.

St John's Gate, St John's Lane Clerkenwell London FC1M 4DA

Travel by public transport

- You can get to the Museum of the Order of St John by bus, train and Underground.
- The nearest bus stop is on Clerkenwell Road and is called St John Street (Stop J). It is served by London buses 55 and 243. This bus stop is 132 yards / 121 metres from the Museum.
- There is also a bus stop nearby on St John Street which called St John Street / Goswell Road (Stop M). It is served by London bus 153. This bus stop is 176 yards / 160 metres from the Museum.
- All London bus services are accessible for wheelchair users.
- The nearest train and Underground station is Farringdon. It is 0.2 miles / 0.3 km from the Museum.
- Farringdon Station is served by the Circle, Hammersmith & City, and Metropolitan lines, and by Thameslink services. Accessibility information can be found on the Transport for London website and on the Thameslink website.
- You can get a taxi with Swift Cars by calling 020 7328 3333. This taxi company does not have wheelchair accessible vehicles.
- You can get a taxi with ComCab by calling 020 7908 0271. This taxi company has wheelchair accessible vehicles.

Parking at St John's Gate



There is a drop-off point at the main entrance, and parking spaces for visitors with access requirements can be pre-booked.

- There is a drop-off point either side of St John's Gate. One is accessed from St John's Lane and the other from St John's Square/ Clerkenwell Road. The roadway is flush with the pavement in both locations.
- Limited vehicle parking is available for visitors with access requirements and spaces
 can be pre-booked (subject to availability) by contacting the Museum. These parking
 spaces are located on the south side of St John's Gate and are accessed from St
 John's Lane.
- Free parking on the south side of St John's Square is also available to Blue Badge holders, and to all on Sundays and Bank holidays. This is on the north side of St John's Gate and is accessed from Clerkenwell Road. For more information about parking, please visit the relevant section of Islington Council's website: https://beta.islington.gov.uk/parking/where-to-park/parking-for-disabled-people

Arrival



The main entrance to the Museum at St John's Gate.

Path to main entrance

- From the street to the main entrance, there is level access.
- The path is 1200mm wide, or more.

Main entrance

- The main entrance has level access.
- The main door is side hung and manual.
- The door is 930mm wide.

Getting around inside St John's Gate

★ Reception and shop



The Museum reception

- The main door opens directly into the reception and shop area where you will find a member of staff.
- The desk has a low section.
- The route around the reception and shop area is 800mm wide, or more.

Museum public toilets




There is a public toilet for disabled visitors in the Museum.

- There is a public toilet in the Museum for disabled visitors.
- From the Museum galleries to the public toilet, there is level access.
- The toilet door is 900mm wide.
- There is a space of 1160mm in front of the toilet.
- The seat is 480mm high.
- The direction of transfer to the toilet is from the front only.
- There are handrails in the toilet.
- The nearest Changing Places toilet is located 0.6 miles away in the Barbican Centre.

The guided tour route


Stop 1: The south side of St John's Gate

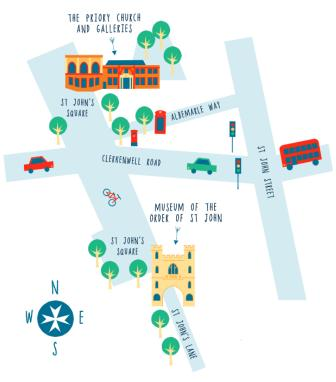


The south side of St John's Gate

• From the Museum reception to the south side of the Gate, there is level access. The ground is paved in a mixture of flagstones and cobbles.

Stop 2: St John's Square





St John's Square

- The distance between St John's Gate and St John's Square is 100m, the majority of which is paved in flagstones.
- The route is dissected by Clerkenwell Road and Albemarle Way.
- Clerkenwell Road has a pedestrian crossing with dropped kerbs and a refuge island.
- There is a dropped kerb for the crossing over Albemarle Way.



Clerkenwell Road has a pedestrian crossing with dropped kerbs and a refuge island.



There is a dropped kerb for the crossing over Albemarle Way.

Stop 3: The Priory Gallery



The Priory Gallery

- From St John's Square to the Priory Gallery there are four ascending steps. There are no handrails.
- There are no seats in the Priory Gallery.



From St John's Square to the Priory Gallery there are four ascending steps. There are no handrails.

Stop 4: The Crypt



The Crypt

- From the Priory Gallery to the Crypt there are four descending steps back into St John's Square and then three ascending steps up into the church foyer. There are no handrails.
- From the Church foyer down into the Crypt, there are 23 descending steps. The steps are split over 3 flights of 6, 12 and 5 steps respectively, with a landing in between each flight. A permanent handrail is available on the right hand side of the first flight and both sides of the second and third flights, as you descend.
- There are seats in the Crypt.



From the Church down into the Crypt there are 23 steps.

Stop 5: The Priory Church



The interior of the Priory Church.

- From the Crypt to the Church foyer you return up the same 23 steps, split over 3 flights of 5, 12 and 6 steps.
- From the Church foyer into the Church, there are 3 steps. A permanent handrail is available on the right as you ascend.
- There are seats in the Church.



From the Church foyer into the Church, there are 3 steps. A permanent handrail is available on the right as you ascend.

Stop 6: The Cloister Garden



The Cloister Garden

- From the Church to the Church foyer you return down the same three steps, then a further three steps back outside into St John's Square.
- From the St John's Square to the Cloister Garden, there are four ascending steps followed by three descending steps. There are no handrails.



There are three descending steps into the Cloister Garden. There are no handrails.

Stop 7: St John's Square

- The tour will finish in St John's Square.
- From the Cloister garden to St John's Square, there are three ascending steps followed by four descending steps. There are no handrails.

Guide last updated: 19 November 2021